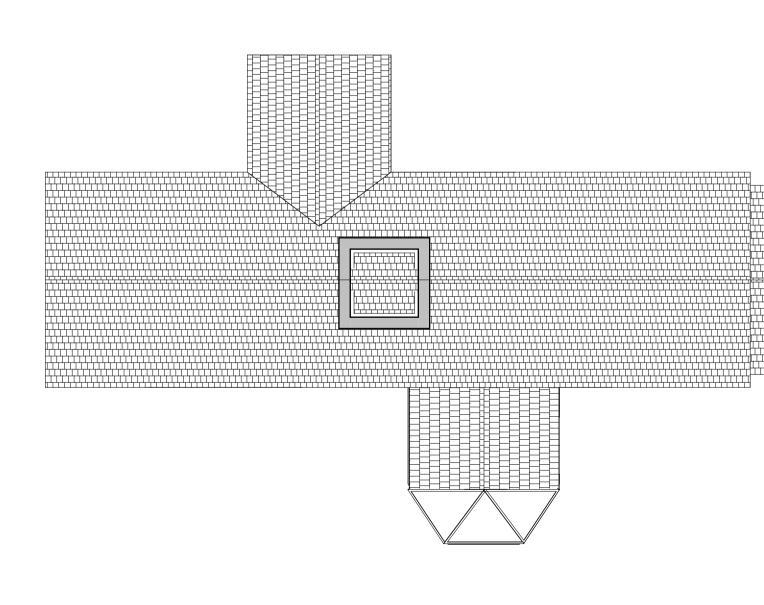
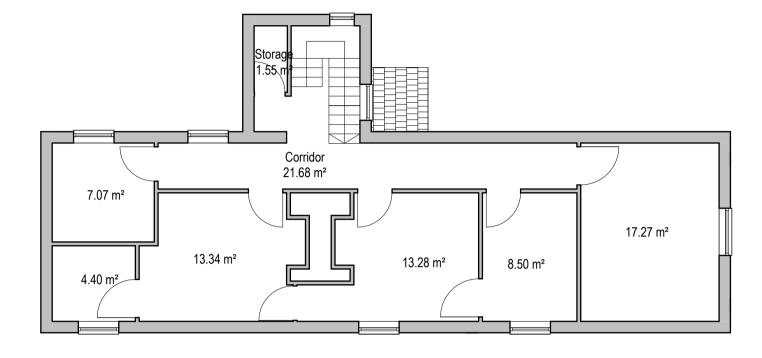


1 1 : 100 - Proposed GF Plan




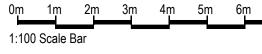
3 1:100 - Proposed Roof Plan

© WSP (Real Estate & Infrastructure) Limited <File Path to Central File>



2 1:100 - Proposed FF Plan





____ GENERAL NOTES

- a. This drawing is confidential and copyright and owned by WSP (Real Estate & Infrastructure) Ltd. and is for use on this site only unless contractually stated otherwise.
 b. Dimensions are not to be scaled from this drawing. Discrepancies and / or ambiguities within this drawing, between it and information given elsewhere, must be reported immediately to the architect for clarification before proceeding.
 c. Graphical representations of equipment on this drawing have been co-ordinated, but are approximations only. Please refer to the Specifications and / or Details for actual sizes, or specific contractor construction information where only design intent is provided.
 d. This drawing is to be read in conjunction with all other relevant architectural drawings and specifications as well as the drawings and specifications of other design disciplines, including structural engineers and building services engineers.
 e. It is assumed that all works on this drawing will be carried out by a competent contractor, aware of their duties under CDM redulations 2015 and working to a construction phase plan developed by the Priciple Contractor.

Rev Description Status Planning			
		(Chk'd / App'd)	Date
•			
Public			
Client	Nor	folk	
		/ Council	
Director	e Bygrave of Highways, Tr	ansport & Waste	
Norfolk C County H Martinea			
Norwich	NR1 2SG		
Project Norwich We	otomo I :		
		IN I YOUU	
Drawing			
0			
ow Earm	Dronooo	d Elaar Di	000
Low Farm -	Propose	a Fioor Pi	ans
	•		
Scale @ A1	Drawn	Checked	Approved
Scale @ A1 1:100	Drawn EC	Checked EC	Approved DS
Scale @ A1 1 : 100 Project No.			
1:100 Project No.		EC Date	DS
1 : 100		EC	DS
1:100 Project No.		EC Date	DS
1:100 Project No. 260275 Drawing Identifier	EC	EC Date 22.0	DS 5.24
1 : 100 Project No. 260275	EC	EC Date	DS 5.24
1:100 Project No. 260275 Drawing Identifier project origin	ZONE level f	EC Date 22.0	DS 5.24 er revis
1:100 Project No. 260275 Drawing Identifier	ZONE level f	EC Date 22.0	DS 5.24 er revis
1:100 Project No. 260275 Drawing Identifier project origin	ZONE level f	EC Date 22.0	DS 5.24 er revis
1:100 Project No. 260275 Drawing Identifier project origin	ZONE level f	EC Date 22.0	DS 5.24 er revis
1:100 Project No. 260275 Drawing Identifier project origin	ZONE level f	EC Date 22.0	DS 5.24 er revis
1:100 Project No. 260275 Drawing Identifier project origin	ZONE level f	EC Date 22.0	DS 5.24 er revis
1:100 Project No. 260275 Drawing Identifier project Origin 260275 -WSP-F	zone level f FER- 00 - [EC Date 22.0	DS 5.24 er revis
1:100 Project No. 260275 Drawing Identifier project Origin 260275 -WSP-F	zone level f FER- 00 - [EC Date 22.0	DS 5.24 er revis
1:100 Project No. 260275 Drawing Identifier project Origin 260275 -WSP-F	zone level f FER- 00 - [EC Date 22.0	DS 5.24 er revis
1:100 Project No. 260275 Drawing Identifier project Origin 260275 -WSP-F	zone level f FER- 00 - [EC Date 22.0	DS 5.24 er revis
1:100 Project No. 260275 Drawing Identifier project Origin 260275 -WSP-F	zone level f FER- 00 - E	EC Date 22.0 orm discip. numb DR - A - 0500	DS 5.24 er revis
1:100 Project No. 260275 Drawing Identifier project Origin 260275 -WSP-F COSC architect member of Quest House, Fortran F	zone level f FER- 00 - E	EC Date 22.0 orm discip. numb DR - A - 0500	DS 5.24 er revis
1:100 Project No. 260275 Drawing Identifier project Origin 260275 -WSP-F	zone level f FER- 00 - E	EC Date 22.0 orm discip. numb DR - A - 0500	DS 5.24 er revis